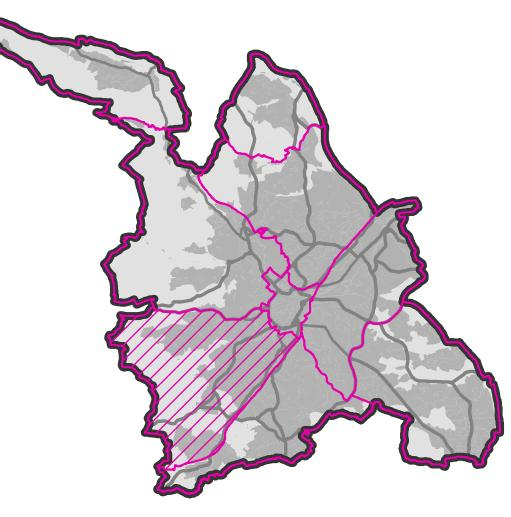
# The Sheffield Plan

Publication (Pre-Submission) Draft Changes post Public Consultation

> Policies Map July 2023

## South West Sheffield Sub Area



#### Site Allocations

Strategic Housing Site
Housing Site
Strategic Employment Site
Employment Site
Strategic Mixed Use Site
Mixed Use Site
Strategic Leisure and Recreation Site
Open Space Site

### Routes

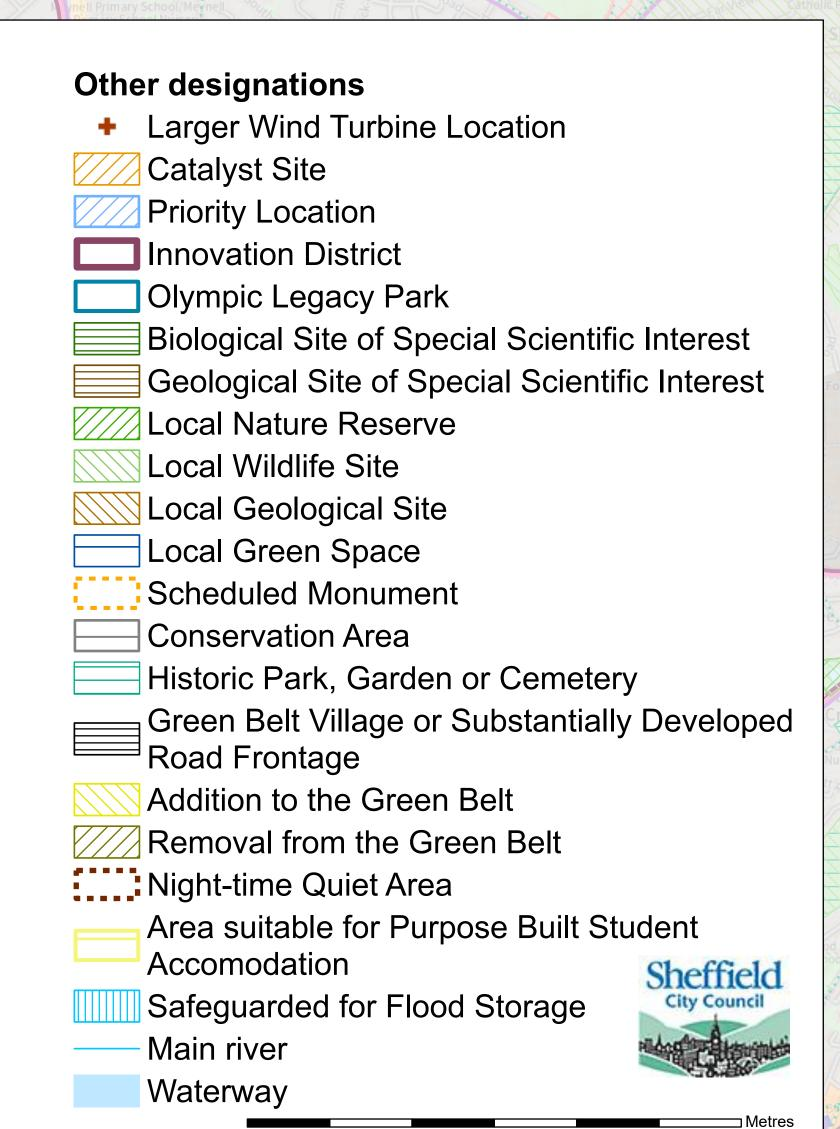
- Strategic Road Network
- Strategic Route for Heavy Goods Vehicles
- Strategic Road
- Safeguarded Route for the Innovation Corridor
- Cycle route (existing)
- Connecting Sheffield
- Mass Transit Corridor
- Gateway Route
- Supertram stop
- Supertram route

#### **Policy Zones**

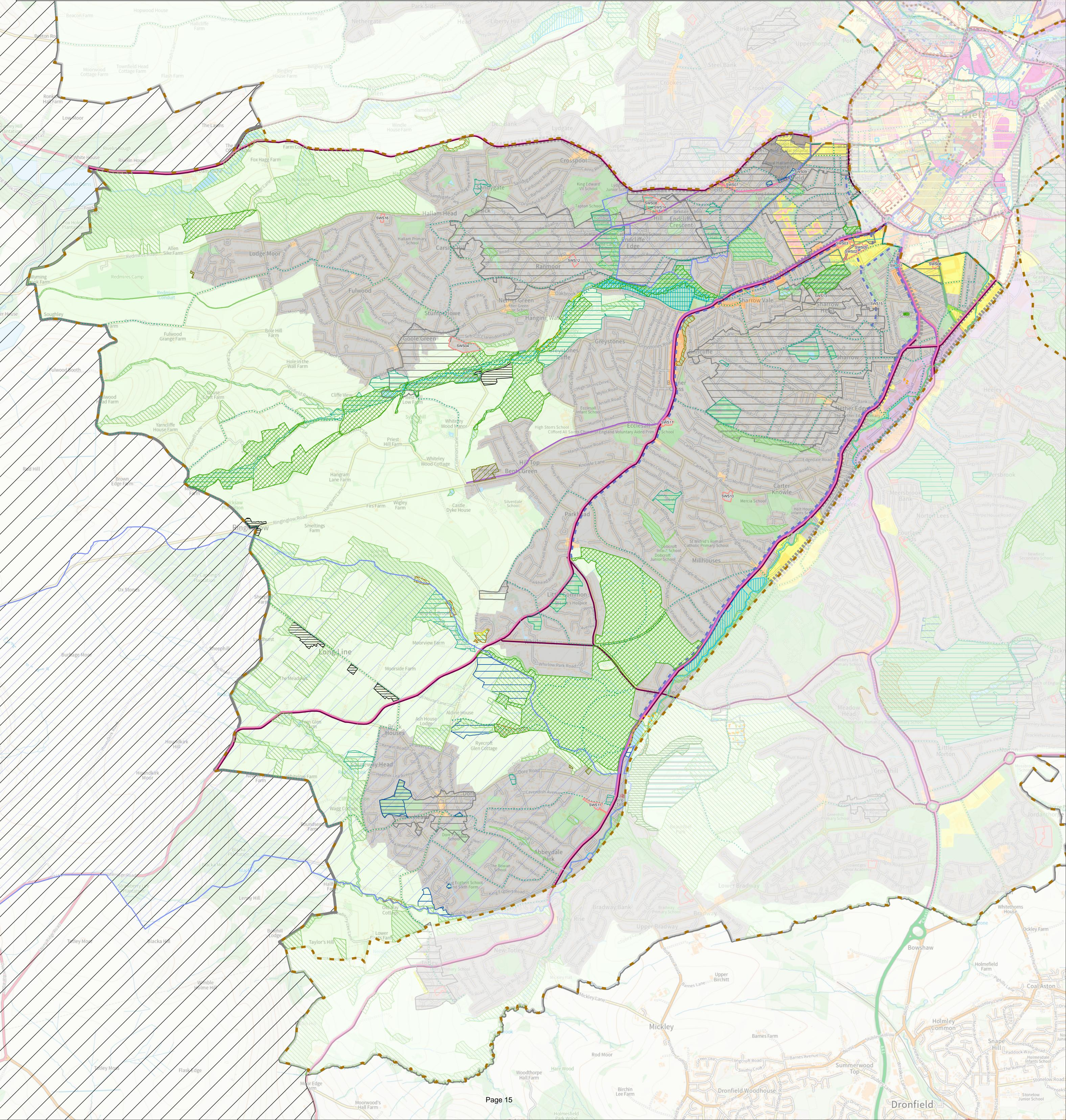
City Centre Office Zone
General Employment Zone
Industrial Zone
Residential Zone
City Centre Primary Shopping Area
District Centre
Local Centre
Central Area Flexible Use Zone
Flexible Use Zone (Outside the Central Area)
Cultural Zone
University/College Zone
Hospital Zone
Urban Green Space Zone
Green Belt

# Boundaries

- Central Area Neighbourhood
- City Centre
- Sub Area
- Designated Neighbourhood Plan Area
- Peak District National Park
- Sheffield Local Planning Authority



© Crown copyright and database rights 2023 OS licence number 100018816. You are permitted to use this data solely to enable you to respond to, or interact with, the organisation that provided you with the data. You are not permitted to copy, sub-licence, distribute or sell any of this data to third parties in any form.



This page is intentionally left blank